

# SURREY ARCHAEOLOGICAL SOCIETY

CASTLE ARCH, GUILDFORD GU1 3SX

Tel/ Fax: 01483 532454

E-mail: surreyarch@compuserve.com

Website: ourworld.compuserve.com/homepages/surreyarch

Bulletin 349

May 2001

# Towards a Research Agenda for the 21 st Century:

# **ARCHAEOLOGY IN SURREY 2001**

Weekend Conference 2nd and 3rd June 9-5.30 University of Surrey, Guildford

Seventeen years ago the last major conference of Surrey's early past led to the publication of *The Archaeology of Surrey to 1540* (1987). Since then new fieldwork and research, allied with a new range of analytical approaches, have reshaped the ways in which we view our past. This conference will provide an opportunity to hear about new theories about the historic county in thematic and cross-curricular ways. The intention is not to attempt a complete overview, or even an of the 1987 volume, but to offer new perspectives for future archaeological work at both professional and amateur levels.

# Saturday Morning

A Future for the Past: Priorities in English Archaeology. David Miles, English Heritage.

"....creberrima aedificia..." Peter Reynolds, Butser Ancient Farm Project.

Perception and Sequence in the Prehistoric Landscape of Southern Britain. David Field, English Heritage.

Settlement Patterns and the Landscape of Surrey in the Early to Mid Saxon Period. Martin Welch, University College, London.

# Saturday Afternoon

The Archaeology of Industrialisation. Marylin Palmer, University of Leicester.

**6000 Years of Pottery.** Phil Jones, Surrey County Archaeological Unit.

Iron Production in Surrey. Jeremy Hodgkinson, Wealden Iron Research Group.

The Surrey Defences Survey. Chris Shepheard, Surrey Industrial History Group.

# Sunday Morning

Society and Settlement in the Iron Age. Rob Poulton, Surrey County Archaeological Unit.

Roman Religious Sites in the Landscape. David Bird, Surrey County Council.

Filling the Empty Spaces: Some Aspects of Secondary Settlement in the Late Saxon and Early Medieval Periods. Judie English, Surrey Archaeological Society.

The Impact of Royal Landholdings in Surrey During the 16th and 17th Centuries. Simon Thurley, Museum of London.

# Sunday Afternoon

Manors and Other Settlements. Dennis Turner, Surrey Archaeological Society.

**Vernacular Architecture in the Weald.** Annabelle Hughes, Research Consultant on Historic Buildings.

Kingston: Saxon Royal Estate to Post-medieval Market Town. Phil Andrews, Wessex Archaeology. In the City's Shadow? Surrey as Part of London's Hinterland c1300-1600. James Galloway, Centre for Metropolitan History, Institute for Historical Research.

Fees: £35 both days; £20 one day (including tea/coffee) for Surrey and Sussex Archaeological Society members, as well as for full-time students.; £45 and £35, respectively, for others. Buffet lunches available at £5.50 per day. Booking forms and enquiries Tel: 01483 532454. Details of hotels and guest houses Tel: 01483 123456.

# **COUNCIL NEWS**

#### Council Members

At a meeting of Council on Friday, 27th April 2001, David Bird, Principal Archaeologist, Surrey County Council, Matthew Alexander, Curator, Guildford Museum, and Pat Reynolds, Museum Education Officer were invited to become coopted members of Council.

#### Grants

On the recommendation of the Grants and Special Projects Committee, Council approved the following grants:

- (a) A grant of £1000 to the City of London Archaeological Trust towards the cost of producing a monograph on early post-medieval (1500-1700) unglazed wares from London. The study, one of a series, is intended to provide a corpus of the major types of pottery used in London.
- (b) A grant of £500 to Nicholas Riall towards the costs of preparation for publication of data from 1985-6 excavation at Borelli Tile Yard, Farnham. The roof tile kiln is possibly the earliest known medieval example in Britain and the only one to have been excavated as a research project. It is anticipated that matching funding will be provided by Waverley Borough Council.
- (c) A grant of £700 to Peter Hopkins who has undertaken the preparation for publication of a corpus of medieval documents relating to Westminster Abbey's manor of Morden. Account and Court Rolls have been microfilmed and a facsimile of an Extent obtained. These will be printed in parallel with a translation. The grant represents a contribution to the costs which already exceed £2300.

# Annual General Meeting

The date of the AGM will be Sunday, 2nd December at Painshill, near Esher. Full details will follow.

#### **New Members**

We are pleased to welcome the following new members to the Society:
Boddy, Mrs A M, 12A Wey Close, Ash, Aldershot, GU12 6LY
Branch, Dr N, Royal Holloway Geography Dept, Egham Hill, Egham, TW20 0EY
Burwell, Mr C P, 4 Knightsbridge Crescent, Staines, Middx. TW18 2QR
Butler, Mrs B J, 126 Fleetside, West Molesey, KT8 2NQ

Calder, Mr R J. 15 Gables Avenue, Ashford, Middx. TW15 2TA Cooper, Ms M, 67 Rushett Close, Long Ditton, KT7 0UT Evans, Mrs JE, 19 Ashley Park Crescent, Walton on Thames, KT12 1EX Fettner, Mr & Mrs S, 3 Clockhouse Cottages, Enton Lane, Godalming, GU8 5AR Groves, Miss K K, 6 Bryan Close, Sunbury-on-Thames, Middx. TW16 7UA Hawker, Mrs H D. 10 Oatlands Close, Weybridge, KT13 9ED Hopkins, Mrs E L, 34 Dorking Road, Chilworth, GU4 8NR Lewis, Mr P, One Oak, Knoll Lane, Godalming, GU7 2EP Marriott, Mrs A, Pennines, Guildown, Guildford, GU2 4EU McCarthy, Mrs K, 3 Parklands, Oxted, RH8 9DP Mills. Mrs B L. 16 The Spinney, Great Bookham, Leatherhead, KT23 3PZ Mueller, Ms B, 28 Coniston Drive, Folly Hill, Farnham, GU9 0DB Simmons, Mrs D, Pear Tree Cottage, Little Tangley, Wonersh, GU5 0PW Soper, Mr G, 16 Furze Close, Redhill, RH1 1DN Tatlow, Mr & Mrs P, Mervil Cottage, Malthouse Lane, Hambledon, GU8 4HG Turner, Mr & Mrs S, 27 Burley Close, London SW16 4QQ Wells, Mr J K, 10 Longmead, Merrow, GU1 2HW Whiffin, Miss H, Cadogan, Barnett Lane, Wonersh, Guildford, GU5 0RZ Wilmshurst, Mr R F, Felday, 25 Grantley Road, Guildford, GU2 8BW Wilson, Mr A D, 31 New Road, Chilworth, Guildford, GU4 8LR Woodhouse, Mr R F, 6 Wray Park Road, Reigate, RH2 0DD

# ARCHAEOLOGICAL RESEARCH COMMITTEE

#### Insurance and Indemnities

## **Excavation Directors and Diggers please note:**

**Excavation Insurance:** Directors of excavations are reminded that for insurance purposes it is essential that notification be given of any forthcoming excavation, whether or not involving mechanical diggers. 'Fieldwalking' and 'surveying' must also be notified. Notification must be given to Mrs Rose Hooker, Hon Secretary of the Committee, at 59, Thornton Place, Horley, Surrey RH6 8RZ Tel: 01293 411176, who will send you the appropriate form for completion. Please remember that COVER AFTER THE EVENT IS TOO LATE!

Personal Accident Insurance: All volunteers on excavations, including fieldwalking, measuring and other connected activities should be fully aware that the Society's insurance policy does not cover tham for injury or sickness and, thereby, loss of earnings, should that injury be self-inflicted or the result of their own neglect. All volunteers should, therefore, arrange for PERSONAL ACCIDENT INSURANCE through their own insurers before they engage in excavation activities. Remember please that if you accidentally put a pickaxe through someone else's foot, or if they do it to you, that will be covered but if you put it through your own foot then that will be your own responsibility and nobody else's! Directors of excavations please bring this matter to the attention of all your volunteer diggers.

**Loss and breakage of equipment:** As the Society bears the first £50 of any claim there is no use making a claim for anything less although the circumstance should be reported to the Archaeological Research Committee. For losses over £50 full details of the equipment and circumstances should be reported as soon as possible. Where theft is suspected the matter must be reported to the local police at once.

Other activities such as visits and conferences: If any Local Society or Group operating under the Society's insurance cover wishes to insure a specific event or

visit, then it is necessary to complete the appropriate form, obtainable from Castle Arch. This is particularly important when non-members are participating. In addition strict hiring conditions may sometimes be imposed which need to be submitted with the above form.

Indemnities: Some indemnities required by landowners and contractors go beyond the acceptable liability of Surrey Archaeological Society and its insurance cover for excavations. All indemnity forms MUST be signed by one or other of the OFFICERS OF THE SOCIETY who have been appointed by the Council of the Society to act in this matter. In the first instance a copy of every indemnity required must be forwarded to the Hon Secretary, Rose Hooker at the address shown above. A further copy should, at the same time, be sent to the Society's Hon LEGAL ADVISER (c/o Castle Arch, Guildford GU1 3SX).

LOCAL SOCIETIES or GROUPS excavating under Surrey Archaeological Society's insurance cover MUST COMPLY with this procedure. Other excavators would be well advised to take legal advice before signing any form of indemnity. The following honorary officers of the Society have been authorised by Council to sign indemnities on behalf of the Society: The President, The Secretary, The Treasurer.

# FIELDWORK BY SURREY COUNTY ARCHAEOLOGICAL UNIT DURING 2000

#### Introduction

The number of sites investigated by the Surrey County Archaeological Unit in 2000 was at a slightly lower level to the previous three years, although several larger sites kept the amount of time in the field at a similar or slightly higher level. As always (see *Bulletin* 336) the distribution of sites on the map reflects development pressures rather than archaeological significance.

It is hard to discern any particular pattern to the archaeological results when 2000 is looked at in isolation. Set against the results of the last few years, however, it does seem to confirm a number of the general trends remarked upon last year (*Bulletin* **336**). There can be no doubt that a number of these suggested trends will receive more extended consideration at the June conference organised by the Society (Archaeology in Surrey 2001, 2-3 June). When next year's round-up appears it may be appropriate to measure the results of 2000 and 2001 against the new ideas that will have emerged.

The whole team was involved in carrying out this work. Many of the excavations and evaluations were directed by Graham Hayman. Others were directed by Mark Dover and Jim Stevenson, as well as Giles Pattison, Rob Poulton, and Jane Robertson, and the second and last named were also responsible, together with Nick Marples, for many of the watching briefs. Further assistance with fieldwork was given by Simon Hind. Finds work was undertaken by Phil Jones, Kathy Ayres and Nick Marples, while Giles Pattison was responsible for all of the illustration and design work, except for pottery by Phil Jones. Nowal Shaikhley was responsible for much of the organisation of the work, and also assisted with and carried out a number of fieldwork projects. *NSFF* indicates that no significant finds or features were identified at a site. The consecutive numbering of the sites relates to the centrefold map.

### Elmbridge

- 1 Esher, Sandown racecourse (TQ 1389 6512). Evaluation April: NSFF
- 2 Weybridge, 12 Beechwood Avenue (TQ 0924 6470). Evaluation October: NSFF

3 Weybridge, Atlantis, St Georges Hill (TQ 0886 6290). Watching brief February: NSFF

# Epsom & Ewell

- 4 **Epsom**, Epsom Racecourse/Walton Downs (TQ 218 576 to TQ 218 571. Watching brief September: Some evidence for make up of earlier course of track from Walton to Epsom but otherwise *NSFF*
- 5 Ewell, 121 London Road (TQ 2240 6332). Watching brief August: NSFF

#### Guildford

- 6 Guildford, Castle Hill (SU 9973 4924). Watching brief February to April: A trench to underpin and strengthen a post-medieval wall revealed parts of medieval walls, probably belonging to the Great Hall of the Royal Palace (Poulton 1998). The larger foundation may be the west wall of the Hall, and a slighter, parallel foundation may belong to a pentice. A number of these are known from documents to have linked buildings in the palace complex, including the nearby King's Chambers, with the Hall. Other features seen included levelling layers, a possible pit, and a possible floor surface, but the small area precluded definite interpretation.
- 7 Guildford, 10 Guildown Avenue (SU 9833 4876). Watching brief July to November: NSFF

# Mole Valley

- 8 Leatherhead, 7-11 Bridge Street (TQ 1654 5639). Evaluation June: NSFF
- 9 Newdigate, Old Rectory (TQ 1980 4212). Evaluation November: NSFF
- 10 Cudworth, Water Main (TQ 1985 4170 to TQ 2175 4175). Watching brief June to August: NSFF

# Reigate & Banstead

- 11 Banstead, Weston Acres, Woodmansterne Lane (TQ 2721 6008). Watching brief February: NSFF
- 12 Banstead, Holly Hill Drive (TQ 2540 5990). Evaluation November: NSFF
- 13 Reigate, Emmott House, Chart Lane (TQ 2583 5039). Evaluation April. NSFF
- 14 Reigate, Reigate Priory Car park (TQ 2531 5002). Watching brief July: NSFF
- 15 Reigate, Reigate Castle (TQ 2530 5035). Watching brief November: NSFF

# Runnymede

- 16 Chertsey, Two Bridges (TQ 0402 6667). Watching brief April: NSFF
- 17 Chertsey, 15, London Street (TQ 0435 6697). Evaluation January: NSFF
- 18 Chertsey, 16 Gogmore Lane (TQ 0410 6690). Watching brief January: NSFF
- 19 Addlestone, Marconi site, Station Road (TQ 0553 6503). Evaluation November: The great majority of the area had been heavily disturbed and produced *NSFF*. A small ditch, tentatively dated to the prehistoric period, was identified in the only intact area.
- 20 Addlestone, Wey Manor Farm (TQ 061 632). Watching brief September: Ditches, probably belonging to a field system were traced in several locations. Pottery recovered was of later Bronze Age date, and in one area was of a sufficient quantity to suggest a settlement site in the near vicinity.

# Spelthorne

- 21 Staines, Lovett Road (TQ 0187 7147). Evaluation December: NSFF
- 22 Laleham, Home Farm (TQ 055 687). Evaluation January: Evaluation of phase 8 of the extraction area completed the archaeological fieldwork in this large mineral extraction site. It was consistent with earlier work in that most or all of the ancient features identified belong to the later Bronze Age. The features included a number of ditches, perhaps parts of a field system, a cremation, three pits, and a

- waterhole, but none of these widely scattered contexts could be related to a definite occupation area.
- 23 Staines, 30-38 Church Street (TQ 0331 7165). Evaluation July: NSFF
- 24 **Staines**, Old Police Station & 10-16 London Road (TQ 0399 7175). Excavation July and August(with follow up work in January 2001): The latest in a series of excavations in the London Road area of Staines (REF) revealed evidence of Roman ritual activity, including human inhumations and cremations, and an animal burial, and pits and ditches which may belong to later, 4th century, settlement. Interpretation is tentative as work is in progress, and no finds analysis has taken place.
- 25 **Staines**, Hengrove Farm (TQ 0528 7209). Watching brief October to November: An 80m long stretch of ditch was observed which probably relates to the possible Bronze Age field system identified here previously (*Bulletin* **336**)
- 26 Sunbury, Turret Works, Fordbridge Road, Sunbury-on-Thames (TQ 0973 6776). Evaluation and Watching brief March and May: A single pit of probable prehistoric date was found, otherwise NSFF

### Surrey Heath/Runnymede

27 Chobham/Ottershaw, Queenwood Farm Golf Course, Chobham Road (TQ 0080 6359). Evaluation/Watching brief March and May: NSFF from the golf course proper, but immediately adjacent to it fieldwalking by Anthony Allen recovered a late Roman domestic pottery assemblage, an interesting and rare discovery in this area

# Tandridge

- 28 Bletchingly, Hillview, Threeways Builders Yard, Castle Street (TQ 3277 5079). Watching brief August: NSFF
- 29 Limpsfield, St. Peter's Church (TQ 4053 5324). Watching brief April: NSFF
- 30 **Haxted**, Haxted Mill (TQ 4182 4551). Watching brief July: A buried wooden beam, perhaps related to control of the water flow to the 16th century predecessor of the present mill, was found

#### Waverley

- 31 Farnham, 11 Nutshell Lane (SU 905 328). Watching brief August: NSFF
- 32 Haslemere, Georgian Hotel (SU 9119 3310). Watching brief October: NSFF
- 33 Runfold, Farnham Quarry (formerly referred to as Runfold Farm Pit) (SU 875) 485). A Watching brief in January was followed by an excavation March to October, which extended considerably the area of excavation in September-December 1999. The archaeological work has revealed a variety of features of Late Iron Age and early Roman origin. These features include numerous ditches. which form parts of field systems and settlement enclosures, with evidence for trackways with ditches to either side. A total of eighteen round houses have been identified, all with entrances to the south-east, where identifiable. Other features include the expected range of pits, and post holes, as well as several substantial waterholes (wells). The development of the settlement over several centuries is implied, and it is hoped that analysis of the finds and features will enable the sequence to be sorted out. Similar enclosed settlements were found a short distance to the north east during the construction of the Runfold Diversion (Blackwater Valley) road system. There were few finds apart from the pottery. which includes interesting assemblages of Iron Age and 1st century Roman material. The latter is almost exclusively of Alice Holt types, and there are a number of definite wasters, although no kilns or kiln debris were found in the excavations.
- 34 **Tilford**, Tilford West Bridge (SU 8717 4351). Survey June of the fabric of the medieval and later bailey bridges, prior to proposed repairs
- 35 Wrecclesham, Weydon school (SU 8297 4540). Evaluation November. NSFF

# LIBRARY NEWS

### Recent Accessions to the Society's Library

Excavations and evaluations carried out by units working within the County, which are reported periodically elsewhere in the *Bulletin*, are omitted here. As before, each entry includes the author, title, publisher and date of publication, followed by the four-digit accession number, and classification number indicating the shelf location of the book.

SURREY - LOCAL

Abdy, Charles Ewell Past. Phillimore 2000 8654 P31 EW

Arnold, Phillip Early Woking Families before 1700. West Surrey Family History Society 2000

3 copies 8611A, B and C. O2

Arnold, Phillip The memorials of St Peter's, Woking Parish Church, including some now lost. 2000 8621 P31 WOK

Bailey, Keith Battersea New Town: a study of local building development 1790-1870, Wandsworth Historical Society 1980 8596 P31 BAT

Bailey, Keith Battersea in the Dark Ages. Wandsworth Historical Society 1971 8597 P31 BAT

Barson, Graham *Frimley and Frimley Green in old picture postcards*. European Library 1991 8651 P31 FRI

Birch, Simon Guildford Borough Local Plan: Deposit Version, February 1999. GBC 1999 8682 P31 GFD

Bott, Alan A guide to the parish church of St Nicholas Compton, Surrey. 2000 8691 P31 COM

Bourne Society A celebration of the Bourne. The Bourne Society 2000 8684 V2

Brooklands Museum Brooklands. Brooklands Museum Trust 1985 8629 P31 WEY

Burchett, Philip *Thames Ditton yesterday: a miscellany of local social history to 1984*. Kristall Productions 1991 8595 P31 TH.D

Burgess, Frank Cheam village past and present: comparative views from 1891-1991. Sutton Leisure Services 1991 8633 P31 CHE

Burnett, George *Tillingbourne: the Tillingbourne Bus story*. Middleton Press 1990 8708 V3

Burns, Peggy Memories of Croydon. True North Books Ltd 1999 8667 P31 CRY

Buss, Brian Horley in wartime: incidents, personal experiences and life in a Surrey parish from 1939-1945. 1994 8715 P31 HOR

Caine, Mary The Kingston Zodiac. Mary Caine 1978 8636 P31 KNG

Callcut, John Shops and shopping in Newdigate [Open all night at Newdigate], Newdigate Society 1986 8594 P31 NWD

Chamberlin, Russell *Guildford town under siege: The Guildford Society 1935-1985.*The Guildford Society 1987 8583 P31 GFD

Clark, F L New Light on Epsom Wells. Pullingers Ltd n.d. 8734 P31 EP

Clarke, Ken Clarke's view of Camberley: a short history of the town up to 1914. n.d. 8628 P31 CAM

Colman, J R The growth and development of Cranleigh. n.d. 8738 P31 CRA

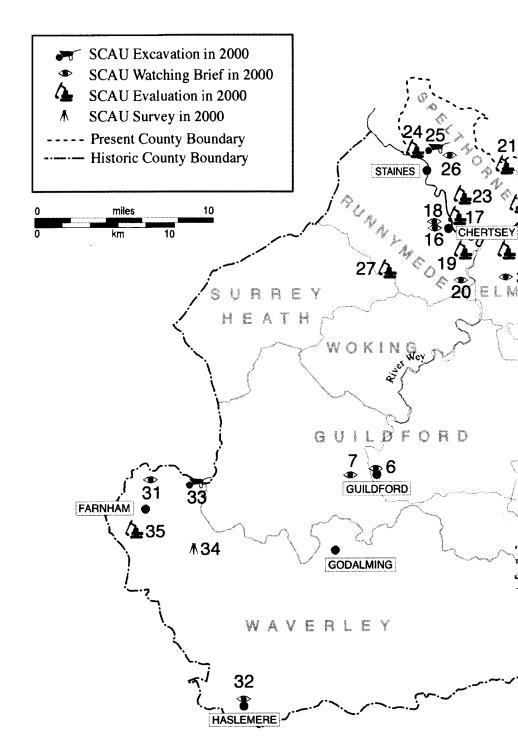
Cornish, Colin A *Royal Kingston's Heritage*. Hendon Publishing Co Ltd 1987 8646 P31 KNG

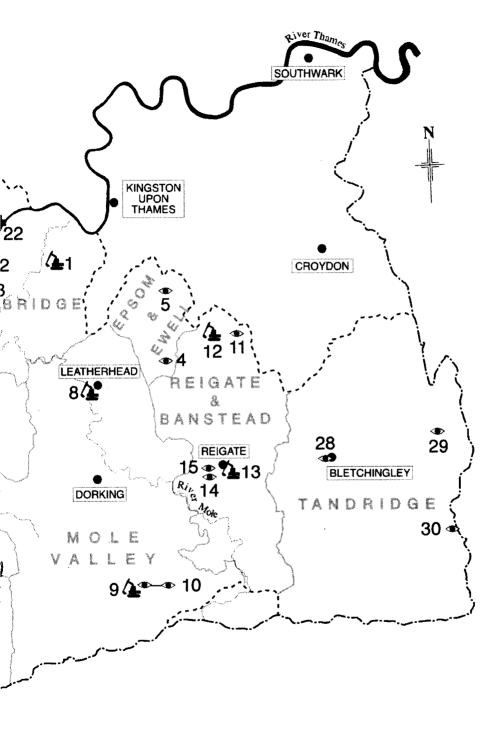
Cotton, Jonathan 40 Years of Nonsuch Antiquarian Society 1960-2000. Nonsuch Ant Soc 2000 8674 P31 CUD

Courlander, Kathleen Richmond: from Kew Green to Ham Common. Batsford 1953 8702 P31 RIC

Cresswell, John Streatham: pictures from the past. Streatham Society 1983 9701 P31 STR

- Cross, H The Kingston Coronation Stone and the coronations at Kingston upon Thames. Kingston Polytechnic 1956 8697 P31 KBG
- Croydon Caving Club Merstham Firestone Quarries: an interim account. Croydon Caving Club 1976 8676 S1
- Culley, Bill Bookham in the Twentieth century. Bill Culley 2000 8683 P31 BKM.G
- Day, Stephen H *Malden old and new: a pictorial history*. Marine Day Publishers 1990 8720 P31 MA
- Day, Stephen H Malden old and new revisited: a second pictorial history. Marine Day Publishers 1990 8719 P31 MA
- Dennett, Malcolm How electricity came to Kingston: the story of Kingston's power stations from 1893-1980. CEGB 1980 8640 P31 KNG
- Dodwell, C R Lambeth Palace. Country Life 1958 8696 P31 LAM
- English, Judie Survey of Ash Ranges. Surrey Archaeological Society 2000 8742 P31 ASH
- Environment Agency Local Environment Agency Plan: Wandle, Beverley Brook and Hogsmill Leap. July 2000. Environment Agency Thames Region 2000 8660 V2
- Environment Agency Wandle, Beverley Brook and Hogsmill Local Environment Agency Plan (LEAP): Statement of Public Consultation, July 2000. EA Thames Region 2000 8661 V2
- Environment Agency Thames Tideway LEAP (Teddington to Tower Bridge) First Annual Review September 2000. EA Thames Region 2000 8673 V2
- Esher District Local History Society *Putting Esher on the map.* EDLHS 1972 8599 P31 ESH
- Franklin, John E The Story of Tilford. Tilford Parish Council 2000 8740 P31 TIL
- Furniss, John Epsom: talk of the town. John Furniss 1992 9652 P31 EP
- Gent, John *Croydon between the wars: photographs from the period 1919 to 1939.*Croydon Natural History and Scientific Society 1987 8721 P31 CRY
- Godden, John British Aerospace presents 75 years of aviation in Kingston 1913-1988. N.d. 8698 V5
- Golden, Grace Old Bankside. Williams and Norgate Ltd 1951 8704 P31 SOU
- Gower, Graham The survey and valuation of all the lands and buildings within the parish of Streatham in the County of Surrey 1803-04. Streatham Society 1971 8582 P31 STR
- Gray, Peter Horne: a history for the millennium. Horne Parish Council 2000 8694 P31 HN
- Green, G W C Putney. Suburban & Provincial 1925 8732 P31 PTY
- Green, James Ham and Petersham as it was. Hendon Publishing Co Ltd 1980 8647 P31 HM
- Greenwood, Jeremy Building Stones of the Reigate area: an economic history up to c 1840. N.d. 8590 S1
- Grover, J W Old Clapham: based on a lecture delivered in the year 1886 ... A Bachhoffner 1887 8727 P31 CLM
- Hall, S C Chertsey and its neighbourhood. 1853 8726 P31 CHY
- Head, R E Godalming in old picture postcards. European Library 1094 8648 P31 GOD
- Higgins, David Clay tobacco pipes from the Dorking area of Surrey. BAR 1985 8699 S3
- Higgs, Tom 300 Years of Mitcham Cricket. N.d. 8590 MB3
- Hills, Daisy Old Frimley: including The Old Warren Estate, St Peter's Church and other stories. Author 1978 8707 P31 FRI
- Hinton, Marion *Medieval and later Pottery made in Kingston upon Thames*. London Archaeologist n.d. 8639 S3
- Horne, Jonathan Nonsuch. N.d. 8644 P31 CUD





- Hunn, David *Epsom Racecourse: its story and its people*. Davis-Poynter 1973 8729 P31 EP
- Ingram, Alan Reflections of yesterday: a retrospective look at Reigate and Redhill. 1982 8723 P31 REI
- Johnson, Howard Wings over Brooklands: the story of the birthplace of British Aviation. Whittet Books 1985 8718 V5
- Johnston, M S A Sketch of Richmond, Surrey with Kew. n.d. 8589 P31 RIC
- Lister, Lalage Nonsuch: pearl of the realm. Sutton Leisure Services 1992 8714 P31 CUD
- Locke, Arthur A short history of Woking. 1980 8725 P31 WOK
- Loobey, Patrick *Putney and Roehampton: positive pastimes from picture postcards.* 1988 8631 P31 PTY
- Lovatt, J W *The Manor of Thorncroft: a short history.* Howard Humphreys and Sons 1977 8642 P31 LEA
- McInnes, Paula *The Croydon Workhouse*. The Croydon Society n.d. 8627 P31 CRY McInnes, Paula *One hundred years of Croydon at work: celebrating the centenary of the Croydon Chamber of Commerce and Industry*. The Croydon Society 1991 8632 P31 CRY
- Mackelworth, Ron *Trades, crafts and credit in a Victorian village: a trading family in Milford, Surrey, 1851-1881.* Family and Community History 1999 8613 P31 WIT
- Martin, Edward A short account of the natural history and antiquities of Croydon. Croydon Times 1923 8710 P31 CRY
- Masefield, Peter Eightieth Anniversary of AV Roe at Brooklands, June 5th 1988. Brooklands Museum Trust 1988 8584 ZA2 VER
- Mayo, Mary Pixham 1862-1912. 1912 8711 P31 DOR
- Michell, Ronald *The Carews of Beddington*. LB Sutton Leisure 1981 8706 ZA2 CAR Milward, Richard *Wimbledon: a Surrey village in maps*. Wimbledon Society Museum 2000 8618 P31 WIM
- Milward, Richard *Historic Wimbledon: Caesar's Camp to Centre Court.* The Windrush Press 1989 8737 P31 WIM
- Morgan, Rex A glimpse of Frank Mason's Churt. The Runciman Press 1988 8630 P31 FRE
- Nash, Aileen Living in Lambeth 1086-1914. Lambeth Borough Council n.d. 8709 P31 LAM
- National Trust Claremont Landscape Garden, Surrey, NT 8637 P31 ESH
- O'Connell, Rory *How we worked: working in Kingston upon Thames, 1900-50*, Royal Borough of KuT 1989 8643 P31 KNG
- Orford, E J The Book of Walworth: being the report of the scheme of study for the year 1925. Browing Hall Adult School n.d. 8735 P31 SOU
- O'Rourke, Valerie *Hop growing and its decline in the parish of Farnham (Surrey)* 1873-1973. Farnham and District Museum Society 1986 8700 P31 FRN
- Oswald, Arthur *The Old Palace, Croydon, Surrey.* Country Life 1965 8641 P31 CRY Packham, Roger *Oxted in old picture postcards.* European Library 1984 8649 P31 OX
- Parker, Penny Wimbledon: a historical glimpse. Merton Library Service 1985 8585 P31 WIM
- Parker, Penny *Mitcham: a historical glimpse*. Merton Library Service 1988 8586 P31 MIT
- Peel, Edward Cheam School from 1645. The Thornhill Press 1974 8731 P31 CHE Pulford, J S L Ashley Road School, Walton-on-Thames. Walton & Weybridge LHS 2000 8665 P31 WAL.T
- Pym, Dorothy Battersea Rise. Jonathan Cape 1934 8703 P31 BAT
- Rymill, David Worcester Park and Cuddington: a walk through the centuries. Buckwheat Press 2000 8616 P31 CUD

- Salter, J R Claygate, Surrey. Council of the Claygate Village 1953 8733 P31 TH.D Sampson, June Kingston and Surbiton old and new: a pictorial history. Marine Day Publishers 1992 8722 P31 KNG
- Saunders, Margaret E *Puttenham and Wanborough: the past in pictures*. Newbridge Publishing 2000 8693 P31 PUT
- Sayers, W C Berwick *Croydon: the official guide*. The Abbey Publicity Service Ltd 1948 8635 P31 CRY
- Sharman, Fay Wisley Garden. The Royal Horticultural Society n.d. 8599 P31 ESH Shelley, Jean Lowfield Heath remembered: a brief history with photographs and memories of a Village which was swallowed up by an airport. Charlwood Society 1984 8583 P31 CHL
- Smith, Peter J Clapham then and now. The Clapham Society 1984 8717 P31 CLM Sowan, Paul W The Firestone Mines at Godstone. Croydon Natural History and Scientific Society 1976 8677 S1
- Spence, Jeffrey *The Caterham Railway: the story of a feud and its aftermath.* The Oakwood Press 1986 8713 V4
- Strivens, J H A Comparison of the 17th and 18th century Manorial Surveys with the Tithe Map in the parish of Blechingley: farm and field boundary changes. 1971 8581 P31 BLE
- Taylor, David C *Downside another look*. Appleton Publications 2999 8692 P31 COB Turrill, W B *The Botanical Gardens of Kew: past and present*. Herbert Jenkins 1959 8736 P31 KEW
- Tutt, Dorothy Warlingham in old picture postcards. European Library 1988 8650 P31 WAR
- Verney, Lucinda Farnham Maltings community centre project. Farnham Maltings Association n.d. 8600 P31 FRN
- Walmsley, Charles The Sage of Albury and the Man Mushroom... n.d. 8601 P31 ALB Wellard, Gordon The story of Camberley 1798-1987: the Victorian village that became a modern town. n.d. 8626 P31 CAM
- Weston, Barry Carew Manor, Beddington: new light on the house and its garden. London Archaeologist 1982 8580 P31 BED
- Weybridge Museum An album of local costume 1868-1953. Weybridge Museum 1977 8638 P31 WEY
- Williams, Judy Woking Official Guide 1985 British Publishing Company 1985 8645 P31 WOK
- Willoughby, Leonard Sutton Place by Guildford: a Surrey manor house. Parts I & II. 1909 8730 P31 WOK
- Winterman, M A Croydon's Parks: an illustrated history. London Borough Croydon n.d. 8724 P31 CRY

(To be continued)

# **MISCELLANY**

# Farnham and the Winchester Pipe Rolls Project

Mark Page

Readers may be interested to learn that the latest phase of the Winchester Pipe Rolls Project, based at Hampshire Record Office, started in October 2000. This is a three-year project, funded by the Leverhulme Trust, in association with the University of Durham. The project is led by Dr John Mullan, formerly of the University of Wales, Cardiff, and supervised by Professor Richard Britnell and Professor Paul Harvey, both of the University of Durham. The project is entitled 'The Transfer of Customary Land on the Estate of the Bishopric of Winchester, 1350-1415', and seeks to identify changes in the relationship between the bishops of Winchester and their customary tenants in the wake of the population collapse caused by the Black Death.

The Winchester Pipe Rolls Project has now entered its eighth year. It owes its existence in large part to the efforts of Hampshire's County Archivist, Rosemary Dunhill, and Chairman of the County Council, Freddie Emery-Wallis, in the early 1990s, and to the generosity of Hampshire County Council, which funded the first project between 1993 and 1996. This led to the translation and publication of editions of two of the Winchester pipe rolls: *The Pipe Roll of the Bishopric of Winchester 1301-2*, ed M Page (Hampshire Record Series, 14, 1996), and *The Pipe Roll of the Bishopric of Winchester 1409-10*, ed M Page (Hampshire Record Series, 16 1999).

The Winchester Pipe Rolls Project entered its second phase towards the end of 1996 thanks to a grant made by the Economic and Social Research Council. This project, led by Mark Page, and supervised by Professor Britnell and Professor Harvey, investigated the landholdings of customary tenants on the manors of the bishopric of Winchester between 1260 and the outbreak of plague in 1349. Some of the findings of this research are to be published shortly in a forthcoming collection of essays based on work into the Winchester pipe rolls and in a Hampshire Paper about the estate and archive of the medieval bishopric. The customary tenants of the manor of Farnham proved to be of particular interest because many of them adopted a particular strategy to deal with the increasing land hunger of the late 13th and early 14th centuries, the period during which the population of England reached its medieval peak. The peasantry of Farnham, a vast manor which included the settlements at Badshot, Churt, Compton, Dippenhall, Dogflood, Elstead, Frensham, Runfold, Runwick, Seale, Tilford, Tongham and Wrecclesham) were fortunate in that they were able to colonise land that previously had not been ploughed. This land was often referred to in the documents as purpresture. Over the course of the first half of the 14th century, an increasing amount of purpresture was acquired by the customary tenants of the manor and added to their virgates or half-virgates (a virgate at Farnham being equal to 32 acres).

It was common for the peasantry in many parts of England during this period to try to acquire additional land to supplement their customary holdings (usually measured in virgates in southern England). This land (often called assart or purpresture) was frequently used to provide a dowry for a daughter on her marriage, or as the means to establish a non-inheriting son with a smallholding. There was too often an active market in assart and purpresture, allowing non-customary tenants of the manor access to relatively small plots of land. At Farnham, however, purpresture tended to 'stick' to the virgates and half-virgates of the customary tenants, which usually remained within the family and descended by inheritance. Once bought, therefore, purpresture was only occasionally sold. This stifled development of an active intervivos land market on the manor and prevented the growth of a large class of tenants holding purpresture alone. An indication of this development is the relatively small number of distress sales caused by the Great Famine at Farnham, which on the Winchester estate appears to have hit hardest in 1316-17. Had there been a large number of independent smallholders, it is likely that the shortage of grain would have forced them to sell their land in order to raise cash to buy food at the prevailing inflated prices. This occurred on many manors throughout England at this time. This is not necessarily to claim that there were no smallholders at Farnham in the early 14th century (there may have been numerous sub-tenants), but that their land transactions were rarely recorded in the Winchester pipe rolls.

The customary tenants of Farnham may have escaped the worst excesses of the Great Famine, cushioned as they were by their relatively large holdings of land. There was no escape, however, from the effects of the Black Death of 1348-9, which ravaged the manor as much as any other on the Winchester estate. The effects of population decline, as a result of continuing outbreaks of plague in the second half of the 14th century, changed the relationship between lords and peasants and provided

customary tenants with more freedom in their choice of landholdings and the opportunity to improve their standard of living. The current phase of the Winchester Pipe Rolls Project will seek to discover exactly how these changes affected the lives of the bishop's tenants in Farnham and elsewhere. In particular, evidence will be sought to assess whether the attachment of certain families to particular parcels of land continued to persist in the new post-plague conditions, whether the peasant land market remained as active after 1350 as before, whether there were changes in the role of women in the land market, whether the bishop lost the ability to exercise control over his tenants and their land, whether the size of peasants' landholdings grew, whether land was withdrawn from agricultural use, and whether the land market contributed to a growing social stratification among the peasantry. The detailed evidence provided by the Winchester pipe rolls promises to yield much useful information about the lives of medieval villages in Hampshire, Surrey and elsewhere which can be used to answer these and other questions.

The current project is expected to continue until October 2003. If you are a member of a local history society and would like to learn more about the Winchester Pipe Rolls Project or about the history of the medieval bishopric pf Winchester in general, a member of the project team would be happy to give a talk to your society. For more details, please contact Dr John Mullan, Hampshire Record Office, Sussex Street, Winchester SO23 8TH.

From the March 2001 Journal of the Farnham & District Museum Society (Vol 12 no 9), with many thanks.

# Flushing out more Warrens

Brian Wilson

Charles Abdy's recent note (*Bulletin* **348**, 14) reminded me that another possible location of a rabbit or hare warren still exists on the site of the old Warren Farm in Pyrford, now a wilderness on the right of the lane leading to Walsham Lock from Warren Lane. (TQ 579 048). Although there is no evidence, this may have been connected with Pyrford Place when it was owned by the Onslow family. Warren Farm appears to have dated from the late 17th or early 18th century. This land is currently the subject of a Planning Application for a Marina.

A further location may have been in Decoy Wood, Wisley (TQ 592 058). This wood was almost certainly the site of the Duck Decoy associated with Pyrford Place. An estate map of c1620 shows the water outlines of the decoy along with warrens with rabbits or hares emerging and fish jumping out of the water. The land surrounding is indicated as a hunting area with deer (Deer Farm still exists nearby) and a pigeon house. The outlines of the duck decoy and possible warren remains existed in Decoy Wood until Wisley Golf Courses was built. Decoy Wood had a large hare population until they were wiped out by shooting in the 1980's.

Finally, a hare warren may have existed south of Walnut Tree Bottom at the base of Merrow Down (TQ 497 029). The property is labelled on the map as Harewarren and was possibly originally part of the large Warren Farm to the north and west of St Martha's Hill. The property has a tall flint wall and what was originally a small cottage. Again, there were many hares in the area until 20-30 years ago.

Hare and rabbit were important supplementary sources of meat for many centuries and taking them controlled by harsh laws. The practice of artificially housing or introducing hares became deemed as 'unsportsmanlike' in the 19th century and coursing tended to give way to hunting on foot or on horseback. Hares were still plentiful in the county into the 19th century and early 20th century. There were dozens of packs of beagles and harriers privately maintained by the larger families until WW1.

In France rabbit warrens are still maintained for hunting. The last one I saw was in the Vendee. It was a fenced area of about 5 acres with several artificial mounds and

hutches. It was next to an abattoir, the owner of which was the leading breeder of Petit Basset Griffon Vendee, a small rough-coated hound breed of ancient origin especially prized for hunting rabbits to this day.

From time to time bassets have been imported from France for hare hunting. The first recorded pack of smooth-haired Basset Hounds was acquired by the 4th Earl of Onslow in 1872 and kennelled in Clandon Park until about 1882. The first rough-coated basset pack was established at Sandringham in 1883 by Queen Alexandra from stock imported from France and disbanded in 1925. Both were used for hunting hares.

# What Shall I Do With My Records?

Alan Gillies

The half-day conference organised jointly by the Society and the Surrey History Service, which took place at the Surrey History Centre at Woking on the 7th of April, was a repeat of the highly successful meeting held in October 2000 (see *Bulletin* **343**), which had been unable to accommodate all those who had wanted to attend. Eve Myatt-Price took the Chair. A variety of topics were covered including those of interest to professional archivists, to representatives of local organisations, and to family historians, for instance: as was shown by the lively and wide ranging discussion at the close of the meeting.

Catherine Carey of the Surrey History Service stressed the importance of storing archives under the correctly controlled conditions. She gave illustrations of the damage which could result from fire, water, incorrect temperature, lapses of security, and even from the handling and use of the material. Advice was given on the packaging, protection and storage of the items.

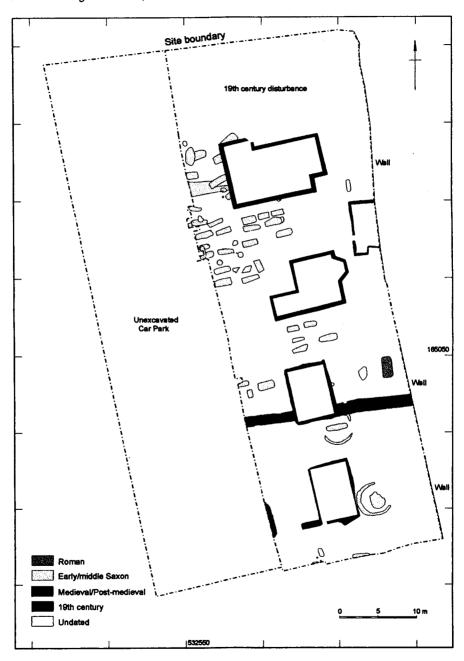
Gillian Drew, Honorary Librarian of the Society, translated the principles given in the previous paper into practice in the context of the Society's collections at Castle Arch. These were shown to be unique within the county and of national significance, particularly in the case of the material in the research collection, which included working notes for projects, some of which had never reached publication. The collections covered archaeology and local history in general but the emphasis was on works dealing with Surrey as a whole and on its individual parishes and features. It was hoped that further development of the computerised database and of the Society's web site would facilitate the exploitation of the collections and make their existence more widely known.

In the final paper Mary Mackey of the Surrey History Centre described the background of the Centre, which opened in 1998, and stressed the value of special collections such as the records of the Broadwood piano manufacturing family and the papers of the Loseley estate (dating from the 12th century and deposited in 1950). The importance of achieves and of them being readily available was emphasised and it was shown that present day documents of a general nature should be retained because of their potential value in the future. Items were received by deposit (as in the case of county and other administrative records), by gift, on long loan, and by purchase. There had been a legal requirement for more than a century for the deposit of Church records, some of which dated from as early as the 15th century. The Surrey History Centre always respected any restrictions placed on the use of archives, such as the period for which they should remain 'closed', no matter from what source they originated.

# Park Street, Croydon: the Plan

The interim account of work by Wessex Archaeology that appeared in the last Bulletin was intended to be preceded by a plan on the front page. Unfortunately, I only

received it the day after presses had rolled, which explains why two Saxon axes from Croydon appeared instead. Nevertheless, the plan remains pivotal for any understanding of the site, so I have included it in this issue.



Park Street, Croydon: All features.

# **COURSES**

### **Pottery Workshop**

A practical 'hands on' workshop on potting techniques is planned for Saturday 7th July from 10am to about 3.30pm at the Farnham Pottery at Wrecclesham, just south of Farnham.

The course will be run by professional tutors from the West Street Potters teaching group and the object is to allow participants to learn a whole range of potting techniques and to be able to understand the background to the various types of pottery that they may come across during archaeological field and excavation work.

There will be a break for lunch at mid-day and an opportunity to tour the historic buildings of the pottery itself. Spaces are limited and there will be a charge of £15 per head to cover the costs. If you have ever wanted to try throwing a pot this is your opportunity. Anyone interested should contact me either via the Society's office (address/tel on the front cover) or email: david-graham@msn.com for further details.

# ARCHAEOLOGICAL METAL DETECTING SURVEY

Sayers Croft Field Centre, Cranleigh Road, Ewhurst.

Thursday 14th June 7.30 - 9.30 p.m.

Thursday 21st June 7.30 - 9.30 p.m

Thursday 28th June 7.30 - 9.30 p.m

Thursday 5th July 7.30 - 9.30 p.m.

Thursday 12th July 7.30 - 9.30 p.m

# One-day metal detecting Survey.

Sunday 8th July 10.00 a.m - 4.00 p.m

To book a place or for more information please contact Elizabeth Whitbourn. Tel: 01483 - 420575 or e-mail jaw@telinco.co.uk mobile no: 07790 451110

# TRAINING EXCAVATION: ROMAN BATH HOUSE KENT ARCHAEOLOGICAL FIELD SCHOOL

# Kent Field Study Centre, near Faversham

Archaeological survey, Roman pottery identification, context recording, section drawing, excavation techniques, first aid for finds and site photography at this bath house attached to a high status villa complex. Three 7-day courses from 30th June to 20th July.

Fees: £30 per day to include tea/coffee

Local accommodation on request

For further information contact the Kent Archaeological Field School, School Farm Oast, Graveney Road, Faversham, Kent, ME13 8UP; Tel: 0208 987 8827 or 0585 700 10?

# KENT ARCHAEOLOGICAL FIELD SCHOOL

Kent Field Centre, near Faversham

Saturday and Weekend Courses through May to July

25-28th May Discovering Ancient Sites

9/10th June Stone Tools in Archaeology: Identification, knapping and visits to

local sites

21/22nd July Post-Excavation Analysis

28/29th July Anglo-Saxon Weekend: Saturday focus on art and especially the

symbolism and production of jewellery, led by Paul Cullen. Sunday tuition on place-names and afternoon tour to put them in context, led

by Margaret Gelling

Fees: £30 per day to include tea/coffee Local accommodation on request

For further information contact the Kent Archaeological Field School, School Farm Oast, Graveney Road, Faversham, Kent, ME13 8UP; Tel: 0208 987 8827 or 0585 700 112

# CENTRE FOR CONTINUING EDUCATION University of Sussex

Ancient Crafts and Technology Summer School Iron Age Activity Centre, Michelham Priory, Upper Dicker, East Sussex Monday July 30th to Friday 3rd August 2001, 10am to 5pm

A week long course giving participants the opportunity to explore ancient crafts and technologies from a practical and hands-on point of view. Subjects to be covered include: pottery, metal-working, wood-working, textiles, building technologies and coracle building.

Tutor: Tristram Bareham Fee: £140 (£60 concession)

Tel: 01273 678527 for further details (Course no. 8300).

## Certificate and Diploma programmes in Archaeology

This autumn sees the introduction of a new two-year, part-time certificate programme alongside the well established and popular 'Certificate in Practical Archaeology'. The new programme, a 'Certificate in Archaeology', will introduce students to a broad range of approaches, methods and theory in archaeology; it aims to explain the history of how people have attempted to reconstruct/interpret the past from archaeological data. The core course is specifically concerned with archaeological theory and includes the historical development of archaeology. A range of option courses enables students to review the known information about, and current and former understandings of, various archaeological periods, topics or places.

Venues: Brighton, Chichester, Fishbourne and Lewes.

For further details about these two Certificate programmes, the individual courses (Archaeological Survey; Archaeological Excavation and Post-Excavation; Maritime Archaeology; Industrial Archaeology; Environmental Archaeology; Archaeology by Experiment; Archaeological Theory; British Archaeology of the First millennium AD, and the Archaeology of Rome - most of which can be taken as 'stand alone' modules) and the Diploma in Archaeology, please contact Yvonne Barnes, Award Bearing Office, CCE, University of Sussex, Brighton BN1 9RE. Tel: 01273 678537 or e-mail: y.d.barnes@sussex.ac.uk

# **EXHIBITIONS**

# Surrey History Centre

Finders Keepers? Archaeology Today 1st May - 2nd June 2001 The Bloody Code: Crime and Punishment in Surrey 1700-1850 12th June - 1st September 2001 The exhibitions are free of charge and can be viewed during the normal opening hours of the Surrey History Centre, 130 Goldsworth Road, Woking, Surrey GU21 1ND Tel: 01483 594594, E-mail: shs@surreycc.gov.uk, web: http://shs.surreycc.gov.uk

# LECTURE SERIES

# Open University and Guildford Museum Partnership Lecture Series Guildhall, High Street, Guildford

21st June 7.30 pm

'Only a Novel': Victorian Readers and Modern Critics. Julia Courtney Can we revisit the Victorian reading experience? What did early readers and critics make of the novels which we admire or ignore today? This lecture aims to address these questions and to suggest new ways of approaching old favourites whilst introducing some less familiar works

To book a place please contact Guildford Museum Tel: 01483 444752. All lectures are free but places are limited.

# **LECTURE MEETINGS**

#### 31st Mav

"Fanny Burney: Pen Portraitist" by Hester Davenport to Egham-by-Runnymede Historical Society in the Main Hall, Literary Institute, High Street, Egham at 8 pm.

#### 2nd June

"Henry VIII and Eltham Palace" by Jonathan Foyle to the Kent Archaeological Society at the Ramsey Lecture Theatre, Christ Church University College, North Holmes Road, Canterbury, at 2.30 pm. Tickets: £3 from ground floor counter.

#### 4th June

"Telegraphs and Semaphores - Admiralty Signalling in Surrey" by Richard Muir to the Woking History at Mayford Village Hall, Saunders Lane, Mayford, at 8 pm. Visitors £2. For further information Tel: 01483 763600.

#### 6th June

"The Burial Grounds of London" by Leslie Grant to the Nonsuch Antiquarian Society at St Mary's Church Hall, London Road, Ewell at 7.45 for 8 pm.

#### 12th June

"Looking at Garden Archaeology - the last 20 years" by Lesley Howes to the Kingston upon Thames Archaeological Society at the Lower Hall of the Friends' Meeting House, Eden Street, Kingston upon Thames, at 8pm.

## 15th June

"The Military Geography of Waterloo" by Terry Hewitt to the University of Surrey Extra-Mural Archaeological Society at the Christian Centre, Dorking at 8 pm. Visitors £2.

#### 28th June

"The Story of Datchet Bridge" by Janet Kennish to Egham-by-Runnymede Historical Society in the Main Hall, Literary Institute, High Street, Egham at 8 pm.

#### © Surrey Archaeological Society 2001

The Council of the Surrey Archaeological Society desires it to be known that it is not responsible for the statements or opinions expressed in the Bulletin.

Next Issue: Copy required by 8th June for the June/July issue.

Editor: Phil Jones, 5, Hampton Road, Newbury, Berks RG14 6DB. Tel/Fax: 01635 581182.