ROMAN STUDIES GROUP



The Group was set up to provide a forum in which members interested in the Romano-British period can discuss and exchange views and to encourage research, fieldwork and publication. It has now been established for more than a decade with about 100 members who enjoy a monthly lecture programme throughout the winter months as well as full-day conferences. A varied programme of visits to museums, villas and other Roman sites, and even an overseas visit to Trier has taken place. Membership is open to all members of Surrey Archaeological Society.

TALKS

One of the many benefits of membership is the series of monthly talks, October-March. Amongst the esteemed external speakers have been Mike Fulford (The completion of the Silchester Project), Harvey Sheldon (Highgate Wood pottery production site), Hella Eckhardt (the Roman Diaspora Project, and New evidence for Roman literacy), Tony King (Roman Wessex), Dougie Killock (Trinity Street, Southwark cemetery), Sam Moorhead (Roman coins), Jon Cotton (Roman Isle of Thanet), Martyn Allen (Roman Rural Settlement Project); David Staveley (Finding Roman roads), Alexis Haslam (Running a commercial archaeological site)



RSG members taking part in English Heritage magnetometry training at Abinger

As well as inviting outside speakers we provide regular feed-back talks on the Group's fieldwork projects, and outside projects in which members have participated.

Roman Archaeological Database

A database was set up by Alan Hall and Phil Stanley to record all published Roman period archaeology in the county. It contains a mapping tool and sites can be searched for by type e.g. finds, crop marks, geophysical evidence, excavation, or location-based e.g. OS grid or radius from site. This is a powerful research tool and it is hoped to make it more widely available.

Site Index									
Site Name	Site number	Source		NGR	Ł	Parish	Site type I	Dating:	
	4379	Portable Ar	TQ	05100	70900	Staines	Find Site	Romano	E V
	4454	Portable Ar	TQ	16300	55300	Leatherhead	Find Site	Romano	E 🗸
Abinger Hammer, east of Felday Lane	2200	Other infor	TQ	0990	4690	Abinger	Find site	C1-4	~
Abinger Hammer, Leasers barn	2412	Portable Ar	TQ	1110	4830	Shere	Find site	C4	~
Abinger, Cocks Farm	6	SMR	TQ	1064	4746	Abinger	Villa - other	C1-4	~
Abinger, Cocks Farm	1753	Portable an	TQ	1063	4741	Abinger	Find site	C1	~
Abinger, Cocks Farm	2276	Other infor	TQ	1070	4750	Abinger	Field system	C1-2	~
Abinger, Eversheds	359	SMR	TQ	1062	4740	Abinger	Find site	C1-4	~
Abinger, Hackhurst Lane	73	SMR	TQ	0960	4780	Abinger	Find site	C2	~
Abinger, Oakwood Curchyard	116	SMR	TQ	1273	3797	Abinger	Find site	C1-4	~
Abinger, St James' Church	755	SMR	TQ	1140	4590	Abinger	Find site	C4	~
Abinger, west of Abinger Lane	2199	Other infor	TQ	1105	4670	Abinger	Cremation(s)	C1-2	~
Addington High School	893	OS card	TQ	3950	6120	Addington	Road	C1-4	~
Addington Palace	1439	OS card	TQ	3650	6380	Addington	Find site	LIA	~
Addlestone, Brooklands Race Track	431	OS card	TQ	0600	6100	Byfleet	Settlement	C1-4	~
Addlestone, Former Marconi Site	1244	SMR	TQ	0557	6511	Chertsey	Ditch(es): bound	LBA-EIA	~

A section of the Roman Archaeology database site list

Members of RSG have been

Meadow excavations, and samples


have been taken and processed from

Church Meadow, Ashtead and Abinger

sites with promising results. A Society

flotation tank is now available at the

CONFERENCES



Three regional conferences have been organised by RSG, thanks in the main to Edward Walker. The subjects were: Agriculture and Food in Roman Britain, Industry in southern Roman Britain, and How Roman was Roman Britain. These events were well received and Oxbow has recently published Agriculture and Industry in South-Eastern Roman Britain, edited by David Bird and containing papers by speakers at both the Agriculture and Industry conferences.



A joint excavation took place with the Basingstoke Archaeological and Historical Society on the Dockenfield Roman tile kiln (photo taken with SyAS' overhead camera)

CO-OPERATION WITH, AND SUPPORT OF, OTHER ARCHAEOLOGICAL GROUPS



RSG supported the Horsham District Archaeology group, on its work at Alfoldean, with a magnetometry survey in the area outside the mansio.

Dissemination of Information

Members in charge of fieldwork projects are also

responsible for ensuring that the information is

disseminated. Interim reports are published in the *Bulletin*

as soon after the excavation as possible, and final reports

are submitted to the publications committee of SyAS for

inclusion in the *Surrey Archaeological Collections*. Articles

have also been published in national archaeological

journals. Presentations are given to RSG members, the

wider SyAS audience and local archaeological societies.

Members have given talks at conference in Kent and

RESEARCH

Research

Over the life of the group several working parties have been set up to look at different aspects of Roman activity in Surrey, including roads, roadside and rural settlements, and villas. Work from these groups has identified, and fed into fieldwork projects. These projects in turn have drawn in volunteers and members to RSG.

Potential research projects include a Cross Wealden Project with the Horsham group and Sussex Archaeological Society as potential partners. The need for a cross-county discussion on the problem of identifying greyware pottery is also being considered.



Using the total station in Church Meadow,

Ewell



TRAINING

The site of Titsey Roman villa with standing walls evident in an area trampled by cattle



Hulled barley from Church Meadow, Ewell


Roman road research - in the early days of RSG much research was done on Roman roads in Surrey, led by Alan Hall, Frank Pemberton and David Calow. This work has led to excavation and both positive and negative evidence for routes across the county.

Training and skills

Members have had the opportunity to take part in training in the following archaeological skills: magnetometry, resistivity and total station surveying, use of digital drawing programs, overhead photography, digital finds photography and environmental processing. Training has either been provided by other members of RSG or SyAS, or outside agencies such as English Heritage. Trained members have then passed on the skills they have learnt to others in the group, and these skills have been used to advance the research and fieldwork projects undertaken by RSG.

Magnetometry and Resistivity

Members have undertaken geophysical surveys as part of several fieldwork projects. Magnetometry at **Flexford** uncovered the extent of Romano-British activity and allowed for targeted excavation within a large site. Current fieldwork on the hill adjacent to the Roman villa at **Abinger** is only possible due to a magnetometry survey aimed at finding evidence for the villa estate, an area not historically considered during villa excavations. Smaller area resistivity surveys were carried out at both sites, both to compare to magnetometry results and to pick up features better recorded by this method. Magnetometry was employed on the triangular earthwork on Ashtead Common in advance of excavation and was used to support the City of London Corporation management plans. A magnetometry survey was also carried out on behalf of English Heritage at **Titsey** Roman villa; it located evidence for enclosures around the villa that was excavated in mid-19th century. Exposed walling was also recorded and recommendations made for conservation work on the site.




Magnetometry of the Titsey villa and environs showing possible enclosures



A map showing the Ewell Stane Street alignment, with sites at Stane Way, St. James Avenue and Bridge Road having been excavated by



David Bird, RSG chairman sharing a poster on Ashtead Roman villa and tileworks at a continental conference




DISSEMINATION OF **INFORMATION**



Field walking

Field walking is used to assess archaeological activity and has been carried out at Abinger, Ewell and Chiddingfold



Bulletins

colleagues.

Interim reports of fieldwork are published in the Society's